CIS


Live passenger information powered by Darwin / TIGER with failover to the other

- Departures
- Arrivals
- Next departing trains
- Next fastest trains

All configurable with or without calling points, with various animation options:

- 1-line, horizontal scrolling
- 3-line, vertical scrolling, paging or paging with flip

Services can be hidden within *n* minutes of departure



Arrivals		Time Nov	13:57
Time	Origin	Platform	Expected
13:58	Sheffield	4A	14:01
14:03	Cardiff Central	5B	On time
14:12	London St Pancras (Intl)	7	On time
14:19	Leicester	3C	On time
14:27	Liverpool Lime Street	3B	On time
14:30	Lincoln Central	4A	On time
14:35	Norwich	6B	On time
14:45	Worksop	1B	On time
14:52	London St Pancras (Intl)	3A	On time
15:01	Sheffield	4A	On time
15:03	Birmingham New Street	6C	On time
15:12	London St Pancras (Intl)	7	On time
15:16	Newark Castle	6A	On time
Page I	of 2	E	M R

Departures Time Now 13			13:56		
Time	Destination	Platform	Expected		
14:07	Birmingham New Street	6A	On time		
Calling at :	(14:13), Long Eaton (14:22), Derby (14:34),	Burton-on-T	rent (14:48), Ta		
14:12	London St Pancras (Intl)	3B	On time		
Calling at : (14:17), Loughborough (14:26), Leicester (14:37), Market Harborough (
14:17	Sheffield	6B	On time		
Calling at : (14:29), Langley Mill (14:35), Alfreton (14:43), Chesterfield (14:55), Drc					
14:26	Worksop	1B	On time		
Calling at:	(14:36), Hucknall (14:41), Newstead (14:46),	Kirkby in As	shfield (14:52),		
14:29	Lincoln Central	3C	On time		
Calling at : Castle (14:52), Collingham (15:03), Swinderby (15:08), Hykeham (15:14					
14:34	Norwich	3B	On time		
Calling at: m (15:07), Peterborough (15:38), Ely (16:13), Thetford (16:39), Norwich EMR					
Page 1 o	of 3	E	M R		

OIS

Simple, powerful interface to send operational messages to screens in correct branding:

- Headline & body text
- Image & body text
- Reverse colour scheme for disruption notices

All templates available with priorities:

- Emergency
- High
- Medium
- Low

Built-in spellcheck & customisable language filter / banned words list





Customer information

Coronavirus Travel Information

Due to the worsening spread of coronavirus, the government is urging everyone to stay at home as much as possible. You should only travel if your journey is essential and compliant with the UK Government's advice. We will continue to run trains for those who need us within the communities we serve.

Since the start of the Coronavirus pandemic, the safety of our customers and our colleagues

For further information, tap your phone on the side of the screen (iPhone users will need an NFC app)



Last updated 12/02/21 14:52







Social media

Shows Tweets and Facebook posts from the official company accounts

Automatically scrolls, shows images and filters out replies





Interactive information

Clear, simple interface


Ability to create sub-menus to organise content and use customer icons where required

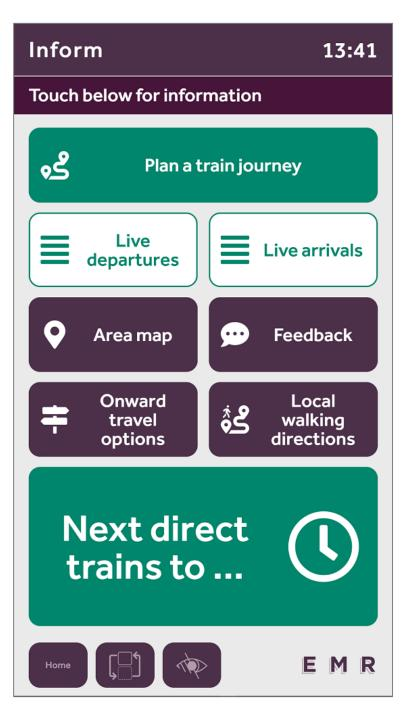
Interactive CIS:

- Departures
- Arrivals

Configurable with or without calling points, with ability to show further service details





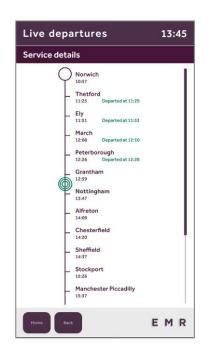


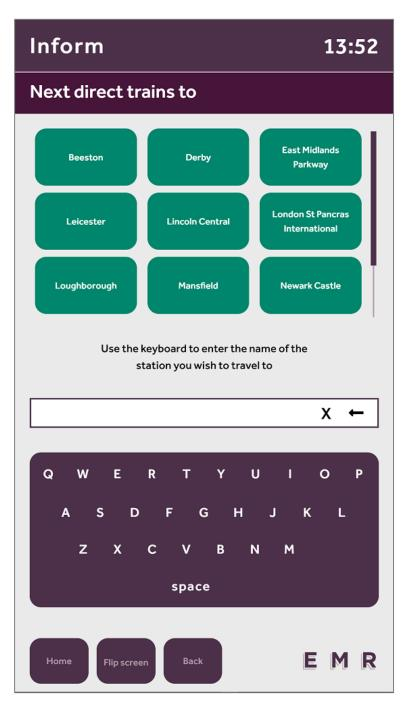
Next direct trains

Shows the next departures that call or terminate at a specific station

- Choose from a list of local favourites
- Use the on-screen keyboard to search for a destination
- Ability to show further service details







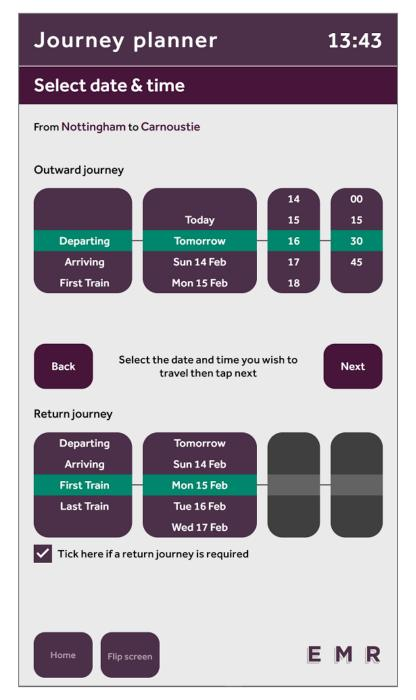
Rail journey planner

National Rail Enquiries powered journey planner

- Select origin (defaults to local station)
- Choose destination
 - Select from a list of local favourites or use the on-screen keyboard to search
- Select a date & time
- Optional return journey if required
- Show full journey details for multi-leg results







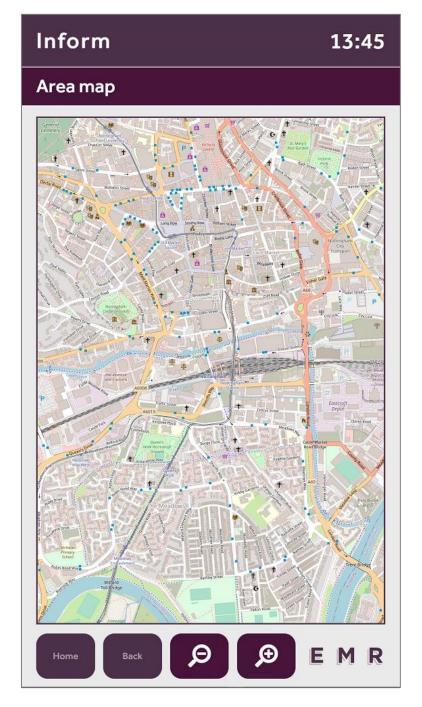
Local information

Station / area map & onward journey information

- Import existing PDF station maps
- Display scalable image from OpenStreetMap





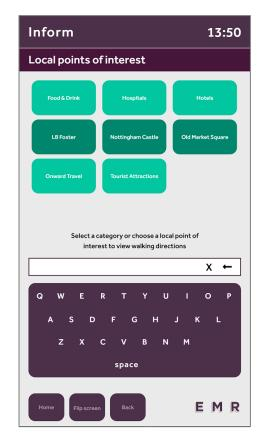


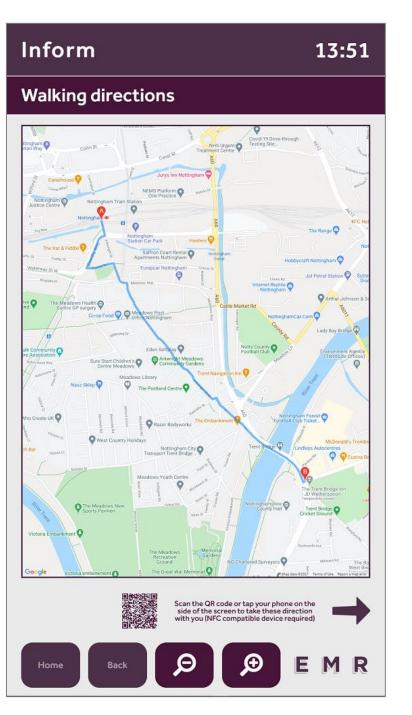
Google walking directions

Walking directions to local landmarks and points of interest

- Choose from local favourites
- Use on-screen keyboard to search
- Filter by category

Scan QR code or tap NFC device for a link to Google Maps on your phone





Onward travel in London

Show multiple Tube maps:

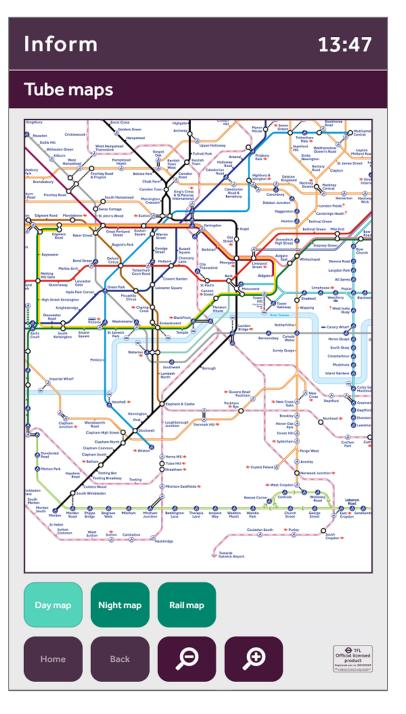
- Day map
- Night map
- Rail map

TfL powered bus journey planner

- Choose origin & destination
- See full details for journeys with changes







Accessibility options

Visually impaired support

- Swap colour scheme for high contrast variant
- Simpler fonts
- Larger text
- Support for TfL black & white Tube map

Flip screen function

- Swap top & bottom halves of screen
- Moves interactive elements into lower portion of screen to make them accessible from a wheelchair

Full support for multiple languages





